	Le	vee Inspection Report			
Name of System: Burr Str		* *			
Name of Segment: Griffit	h				
US Army Corps NLD System ID: 260500 of Engineers ®	0004	NLD Segment ID: 2604000006			
•					
Segment Type: USACE Federally constructed, turne					
Levee Sponsor (Name and Organization): Little Calu	imet River Basin Development Com		0/2022		
Inspection Report Prepared by: Chris Schaal		Date(s) of Inspection: 06/09/2022 - 06/09	9/2022		
		Other Segments Within This System			
Segment Name	NLD Segment ID#	Segment Type	Segment Inspection Rating		
Griffith River Road Levee	2604000014 2604000005	Non-Federally Constructed, local O&M	Minimally Associate		
Gary Burr St	2004000003	USACE Constructed, Public sponsor O&M	Minimally Acceptable		
Contents of Inspection Report:					
Levee Inspection Summary	Type of Inspection	Routine Inspection Periodic	Inspection Special Inspection		
General Items	51				
S Concrete Floodwalls	Purpose of Special	Purpose of Special Inspection:			
Interior Drainage System □ Pump Stations □ FDR System Channels	Ratings:				
Pump Stations	Segment Rating:	Acceptable Minimally Acceptable	Unacceptable No Verdict		
E FDR System Channels	System Rating:	Acceptable Minimally Acceptable	Unacceptable No Verdict		
Public Sponsor Pre-Inspection Form	LSPM Signature:	Malai Galismas	Date Approved: 8/9/22		
General Instructions	LSO Signature:		Date Approved:		

Name	Organization	Discipline	Team
Yuki Galisanao	USACE - Chicago District	LSPM	Levee
Chris Schaal	USACE - Chicago District	Lead/Geotech	Levee
Madhu Karri	USACE - Chicago District	Geotech	Levee
Clayton Insley	USACE - Chicago District	Intern	Levee
Richard Realeza	USACE - Chicago District	Geotech	Levee
Adam Karr	USACE - Chicago District	Geospatial	Sluice Gates
Audry Stooksbury	USACE - Chicago District	Intern	Sluice Gates
Dan Repay	LCRBDC		Levee/Gates
Derek Nimetz	Contractor		Sluice Gates
Simeon Colquit	Contractor		Sluice Gates

Levee Inspection Team Members (Levee Sponsor, USACE, and Others)

Segment Rating Rationale:

[Describe the basis of the Segment rating considering (1) the general condition of the segment, (2) the rationale for Item ratings, categorized by Feature that contributed to the Segment rating, and (3) the number or severity of notable observations/deficiencies. The summary may also include information related to the condition of the levee, not otherwise captured in the Levee Inspection Checklist, if applicable.]

Minor issues with vegetation in the ditch, debris, concrete spalling, rutting, and animal activity. Significant issues with larger vegetation within the vegetation free zone.

System Rating Rationale:

[Synthesize information from the Segment rating rationales for each Segment within the System. For single-segment systems, see segment rating rationale above.]

General Items for All Flood Damage Reduction Segments / Systems: Griffith For use during all inspections of all Flood Damage Reduction Segments / Systems

	Rated Item	Rating		Rating Guidelines	Location/Remarks/Recommendations
1.	Operations and Maintenance	А	A	Levee Owner's Manual, O&M Manuals, and/or manufacturer's operating instructions are present.	Justification: Griffith keeps copies of the O&M manuals at the Public Works office.
	Manuals		Μ	Sponsor manuals are lost or missing or out of date; however, sponsor will obtain manuals prior to next scheduled inspection.	
			U	Sponsor has not obtained lost or missing manuals identified during previous inspection.	
2.	Emergency Supplies and Equipment (A or M only)	Α	A	The sponsor maintains a stockpile of sandbags, shovels, and other flood fight supplies which will adequately supply all needs for the initial days of a flood fight. Sponsor determines required quantity of supplies after consulting with inspector.	Justification: Griffith has about 300 sandbags in the old salt barn at 630 S. Arbogast. Stockpile of sand from the Krooswick borrow site. They usually borrow sandbags from Munster or
			Μ	The sponsor does not maintain an adequate supply of flood fighting materials as part of their preparedness activities.	Hammond.
3.	Flood Preparedness and Training (A or M only)	А	A	Sponsor has a written system-specific flood response plan and a solid understanding of how to operate, maintain, and staff the FDR system during a flood. Sponsor maintains a list of emergency contact information for appropriate personnel and other emergency response agencies.	their response plan. Have arrangements with the
			Μ	The sponsor maintains a good working knowledge of flood response activities, but documentation of system-specific emergency procedures and emergency contact personnel is insufficient or out of date.	School District to utilize three schools for evacuation: 600 Wiggs, 601 Lillian, and 1345 N. Broad St. Have 3 fire stations: Central station located at 130 N Lafayette, North Station located at 1601 Indiana, and South station located at 509 S. Broad. The Town acquired the old Franklin Elementary school at 200 N. Broad when the district closed it and can also be utilized. The YMCA is located there. Griffith Town Hall is utilized as a command center. Griffith uses the RAVE emergency notification system to send messages to residents via phone, email, and web. A tabletop exercise was held in Jan 2019. Updated Flood Handbooks were provided in 2019.

Rated Item	Rating		Rating Guidelines	Location/Remarks/Recommendations
1. Unwanted Vegetation Growth	U	A	The levee has little or no unwanted vegetation (trees, bush, or undesirable weeds), except for vegetation that is properly contained and/or situated on overbuilt sections, such that the mandatory 3-foot root-free zone is preserved around the levee profile. The levee has been recently mowed. The vegetation-free zone extends 15 feet from both the landside and riverside toes of the levee to the centerline of the tree. If the levee access easement doesn't extend to the described limits, then the vegetation-free zone must be maintained to the easement limits. Reference EM 1110-2-301 or Corps policy for regional vegetation variance.	2022-0027 : Large trees near riverside toe. (U) 2022-0029 : Tall vegetation along landside. (M) 2022-0045 : Large trees close to the riverside toe. (U) Recommendation: Cut back large trees from the 15 ft vegetation free zone along the riverside and move tall vegetation.
		Μ	Minimal vegetation growth (brush, weeds, or trees 2 inches in diameter or smaller) is present within the zones described above. This vegetation must be removed but does not currently threaten the operation or integrity of the levee.	
		U	Significant vegetation growth (brush, weeds, or any trees greater than 2 inches in diameter) is present within the zones described above and must to be removed to reestablish or ascertain levee integrity.	
2. Sod Cover		Α	There is good coverage of sod over the levee.	2022-0047 : Good sod cover. (A)
	A	Μ	Approximately 25% of the sod cover is missing or damaged over a significant portion or over significant portions of the levee embankment. This may be the result of over-grazing or feeding on the levee, unauthorized vehicular traffic, chemical or insect problems, or burning during inappropriate seasons.	
		U	Over 50% of the sod cover is missing or damaged over a significant portion or portions of the levee embankment.	
		N/A	Surface protection is provided by other means.	
3. Encroachments	Μ	Α	No trash, debris, unauthorized farming activity, structures, excavations, or other obstructions present within the easement area. Encroachments have been previously reviewed by the Corps, and it was determined that they do not diminish proper functioning of the levee.	2022-0037 : Concrete blocks on the landside slope. (M) Recommendation: Remove the blocks or submit a 408 permit.
		Μ	Trash, debris, unauthorized farming activity, structures, excavations, or other obstructions present, or inappropriate activities noted that should be corrected but will not inhibit operations and maintenance or emergency operations. Encroachments have not been reviewed by the Corps.	
		U	Unauthorized encroachments or inappropriate activities noted are likely to inhibit operations and maintenance, emergency operations, or negatively impact the integrity of the levee.	

	Rated Item	Rating		Rating Guidelines	Location/Remarks/Recommendations
4.	Closure Structures	NA	Α	Closure structure in good repair. Placing equipment, stoplogs, and other materials are readily available at all times. Components are clearly marked and installation instructions/ procedures readily available. Trial erections have been accomplished in accordance with the O&M Manual.	
			U	Any of the following issues is cause for this rating: Closure structure in poor condition. Parts missing or corroded. Placing equipment may not be available within the anticipated warning time. The storage vaults cannot be opened during the time of inspection. Components of closure are not clearly marked and installation instructions/ procedures are not readily available. Trial erections have not been accomplished in accordance with the O&M Manual.	
			N/A	There are no closure structures along this component of the FDR segment / system.	
5.	Slope Stability	A	Α	No slides, sloughs, tension cracking, slope depressions, or bulges are present.	2022-0049 : Uneven slope on landside. (A) Recommendation: Monitor the slope.
			Μ	Minor slope stability problems that do not pose an immediate threat to the levee embankment.	
			U	Major slope stability problems (ex. deep seated sliding) identified that must be repaired to reestablish the integrity of the levee embankment.	
6.	Erosion/ Bank Caving	A	Α	No erosion or bank caving is observed on the landward or riverward sides of the levee that might endanger its stability.	Justification: No issues observed.
			Μ	There are areas where minor erosion is occurring or has occurred on or near the levee embankment, but levee integrity is not threatened.	
			U	Erosion or caving is occurring or has occurred that threatens the stability and integrity of the levee. The erosion or caving has progressed into the levee section or into the extended footprint of the levee foundation and has compromised the levee foundation stability.	
7.	Settlement	A	Α	No observed depressions in crown. Records exist and indicate no unexplained historical changes.	Justification: No issues observed.
			Μ	Minor irregularities that do not threaten integrity of levee. Records are incomplete or inclusive.	
			U	Obvious variations in elevation over significant reaches. No records exist or records indicate that design elevation is compromised.	

	Rated Item	Rating		Rating Guidelines	Location/Remarks/Recommendations
8.	Depressions/ Rutting	Μ	Α	There are scattered, shallow ruts, pot holes, or other depressions on the levee that are unrelated to levee settlement. The levee crown, embankments, and access road crowns are well established and drain properly without any ponded water.	2022-0023 : Rutting on the riverside slope. (M) 2022-0025 : Depression holding water long landside toe. (M) 2022-0031 : Rutting that holds water along
			Μ	There are some infrequent minor depressions less than 6 inches deep in the levee crown, embankment, or access roads that will pond water.	landside drainage ditch. (M) 2022-0041 : Rutting on riverside toe. (M)
			U	There are depressions greater than 6 inches deep that will pond water.	Recommendation: Fill in ruts with topsoil.
9.	Cracking	Μ	Α	Minor longitudinal, transverse, or desiccation cracks with no vertical movement along the crack. No cracks extend continuously through the levee crest.	2022-0039 : Pavement cracking on the crest. (A) 2022-0043 : Vegetation growing in cracks in the pavement cutout. (M)
			М	Longitudinal and/or transverse cracks up to 6 inches in depth with no vertical movement along the crack. No cracks extend continuously through the levee crest. Longitudinal cracks are no longer than the height of the levee.	Recommendation: Remove vegetation from the asphalt and seal cracks to prevent water infiltration.
			U	Cracks exceed 6 inches in depth. Longitudinal cracks are longer than the height of the levee and/or exhibit vertical movement along the crack. Transverse cracks extend through the entire levee width.	
10.	. Animal Control	A	Α	Continuous animal burrow control program in place that includes the elimination of active burrowing and the filling in of existing burrows.	2022-0035 : Animal trail on landside slope. (A)
			Μ	The existing animal burrow control program needs to be improved. Several burrows are present which may lead to seepage or slope stability problems, and they require immediate attention.	
			U	Animal burrow control program is not effective or is nonexistent. Significant maintenance is required to fill existing burrows, and the levee will not provide reliable flood protection until this maintenance is complete.	

Rated Item	Rating	Rating Guidelines	Location/Remarks/Recommendations		
11. Culverts / Discharge Pipes (This item includes both concrete and corrugated metal pipes.)	Α	A There are no breaks, holes, cracks in the discharge pipes/ culverts that would result in significant water leakage. The pipe shape is still essentially circular. All joints appear to be closed and the soil tight. Corrugated metal pipes, if present, are in good condition with 100% of the original coating still in place (either asphalt or galvanizing) or have been relined with appropriate material, which is still in good condition. Condition of pipes has been verified using television camera video taping or visual inspection methods within the past five years, and the report for every pipe is available for review by the inspector.	Justification: Refer to Interior Drainage.		
		M There are a small number of corrosion pinholes or cracks that could leak water and need to be repaired, but the entire length of pipe is still structurally sound and is not in danger of collapsing. Pipe shape may be ovalized in some locations but does not appear to be approaching a curvature reversal. A limited number of joints may have opened and soil loss may be beginning. Any open joints should be repaired prior to the next inspection. Corrugated metal pipes, if present, may be showing corrosion and pinholes but there are no areas with total section loss. Condition of pipes has been verified using television camera video taping or visual inspection methods within the past five years, and the report for every pipe is available for review by the inspector.			
				U Culvert has deterioration and/or has significant leakage; it is in danger of collapsing or as already begun to collapse. Corrugated metal pipes have suffered 100% section loss in the invert. HOWEVER: Even if pipes appear to be in good condition, as judged by an external visual inspection, an Unacceptable Rating will be assigned if the condition of pipes has not been verified using television camera video taping or visual inspection methods within the past five years, and reports for all pipes are not available for review by the inspector.	
		N/A There are no discharge pipes/ culverts.			

Levee Embankments: Griffith

For use during Initial and Continuing Eligibility Inspections of levee segments / systems

Rated Item	Rating		Rating Guidelines	Location/Remarks/Recommendations
12. Riprap Revetments & Bank	NA	Α	No riprap displacement or stone degradation that could pose an immediate threat to the integrity of channel bank. Riprap intact with no woody vegetation present.	
Protection		М	Minor riprap displacement or stone degradation that could pose an immediate threat to the integrity of the channel bank. Unwanted vegetation must be cleared or sprayed with an appropriate herbicide.	
		U	Significant riprap displacement, exposure of bedding, or stone degradation observed. Scour activity is undercutting banks, eroding embankments, or impairing channel flows by causing turbulence or shoaling. Rock protection is hidden by dense brush, trees, or grasses.	
		N/A		
13. Revetments other than	NA	Α	Existing revetment protection is properly maintained, undamaged, and clearly visible.	
Riprap		Μ	Minor revetment displacement or deterioration that does not pose an immediate threat to the integrity of the levee. Unwanted vegetation must be cleared or sprayed with an appropriate herbicide.	
		U	Significant revetment displacement, deterioration, or exposure of bedding observed. Scour activity is undercutting banks, eroding embankments, or impairing channel flows by causing turbulence or shoaling. Revetment protection is hidden by dense brush and trees.	
			N/A	There are no such revetments protecting this feature of the segment / system.

Rated Item	Rating		Rating Guidelines	Location/Remarks/Recommendations
14. Underseepage Relief Wells/ Toe Drainage Systems	NA	Α	Toe drainage systems and pressure relief wells necessary for maintaining FDR segment / system stability during high water functioned properly during the last flood event and no sediment is observed in horizontal system (if applicable). Nothing is observed which would indicate that the drainage systems won't function properly during the next flood, and maintenance records indicate regular cleaning. Wells have been pumped tested within the past 5 years and documentation is provided.	
		М	Toe drainage systems or pressure relief wells are damaged and may become clogged if they are not repaired. Maintenance records are incomplete or indicate irregular cleaning and pump testing.	
		U	Toe drainage systems or pressure relief wells necessary for maintaining FDR segment / system stability during flood events have fallen into disrepair or have become clogged. No maintenance records. No documentation of the required pump testing.	
		N/A	There are no relief wells/ toe drainage systems along this component of the FDR segment / system.	
15. Seepage		Α	No evidence or history of unrepaired seepage, saturated areas, or boils.	Justification: No issues observed.
	Α	М	Evidence or history of minor unrepaired seepage or small saturated areas at or beyond the landside toe but not on the landward slope of levee. No evidence of soil transport.	
		U	Evidence or history of active seepage, extensive saturated areas, or boils.	

Key: A = Acceptable. M = Minimally Acceptable; Maintenance is required. U = Unacceptable. N/A = Not Applicable. FDR = Flood Damage Reduction

Floodwalls: Griffith For use during Initial and Continuing Eligibility Inspections of all floodwalls

	Rated Item	Rating		Rating Guidelines	Location/Remarks/Recommendations
1.	Unwanted Vegetation Growth	М	Α	A grass-only or paved zone is maintained on both sides of the floodwall, free of all trees, brush, and undesirable weeds. The vegetation-free zone extends 15 feet from both the land and riverside of the floodwall, at ground-level, to the centerline of the tree. Additionally, an 8- foot root-free zone is maintained around the entire structure, including the floodwall toe, heel, and any toe-drains. If the floodwall access easement doesn't extend to the described limits, then the vegetation-free zone must be maintained to the easement limits. Reference EM 1110- 2-301 and/or Corps policy for regional vegetation variance.	2022-0005 : Tall vegetation along sheet pile on riverside. (M) 2022-0009 : Tall vegetation growth along riverside of sheet pile. (M) 2022-0011 : Tall vegetation along landside of sheet pile. (M) Recommendation: Cut tall vegetation.
			Μ	Minimal vegetation growth (brush, weeds, or trees 2 inches in diameter or smaller) is present within the zones described above. This vegetation must be removed but does not currently threaten the operation or integrity of the floodwall.	
			U	Significant vegetation growth (brush, weeds, or any trees greater than 2 inches in diameter) is present within the zones described above. This vegetation threatens the operation or integrity of the floodwall and must be removed.	
2.	Encroachments	М	Α	No trash, debris, unauthorized structures, excavations, or other obstructions present within the easement area. Encroachments have been previously reviewed by the Corps, and it was determined that they do not diminish proper functioning of the floodwall.	2022-0007 : Railroad stakes on top of sheet pile. (M) 2022-0013 : Graffiti along entire floodwall on riverside. (M)
			Μ	Trash, debris, unauthorized structures, excavations, or other obstructions present, or inappropriate activities noted that should be corrected but will not inhibit operations and maintenance or emergency operations. Encroachments have not been reviewed by the Corps.	Recommendation: Remove debris and power wash graffiti from the wall.
			U	Unauthorized encroachments or inappropriate activities noted are likely to inhibit operations and maintenance, emergency operations, or negatively impact the integrity of the floodwall.	

Floodwalls: Griffith

For use during Initial and Continuing Eligibility Inspections of all floodwalls

	Rated Item	Rating		Rating Guidelines	Location/Remarks/Recommendations			
3.	Structures (Stop Log Closures and	NA	Α	Closure structure in good repair. Placing equipment, stoplogs, and other materials are readily available at all times. Components are clearly marked and installation instructions/ procedures readily available. Trial erections have been accomplished in accordance with the O&M Manual.				
	Gates) (A or U only)			U	Any of the following issues is cause for this rating: Closure structure in poor condition. Parts missing or corroded. Placing equipment may not be available within the anticipated warning time. The storage vaults cannot be opened during the time of inspection. Components of closure are not clearly marked and installation instructions/ procedures are not readily available. Trial erections have not been accomplished in accordance with the O&M Manual.			
			N/A	There are no closure structures along this component of the FDR segment / system.				
4.	Concrete Surfaces	M Spalling, scaling, and open cracking present, but the immediate integrity or performance of the structure is not threatened. Reinforcing steel may be exposed. Repairs/ sealing is necessary to prevent additional damage during periods of thawing and freezing. 2022 M Spalling, scaling, and open cracking present, but the immediate integrity or performance of the structure is not threatened. Reinforcing steel may be exposed. Repairs/ sealing is necessary to prevent additional damage 2022 M Spalling, scaling, and open cracking present, but the immediate integrity be exposed. Repairs/ sealing is necessary to prevent additional damage 2022 N Spalling, scaling, and open cracking present, but the immediate integrity be exposed. Repairs/ sealing is necessary to prevent additional damage 2022 N Spalling, scaling, and open cracking present, but the immediate integrity be exposed. Repairs/ sealing is necessary to prevent additional damage 2022 N Spalling, scaling, and freezing. Reco	2022-0015 : Crack along entire height on the riverside. Some water in the crack. (M) 2022-0017 : Crack along entire height of					
						Μ	be exposed. Repairs/ sealing is necessary to prevent additional damage	floodwall on riverside. (M) 2022-0019 : Crack on the riverside. (A) 2022-0021 : Large piece of concrete spalling from floodwall on the landside. (M)
			U	Surface deterioration or deep cracks present that may result in an unreliable structure. Any surface deterioration that exposes the sheet piling or lies adjacent to monolith joints may indicate underlying reinforcement corrosion and is unacceptable.	Recommendation: Sawcut and repair concrete, seal cracks.			

Floodwalls: Griffith

For use during Initial and Continuing Eligibility Inspections of all floodwalls

	Rated Item	Rating		Rating Guidelines	Location/Remarks/Recommendations
5.	Tilting, Sliding or	Α	А	There are no significant areas of tilting, sliding, or settlement that would endanger the integrity of the structure.	Justification: No issues observed.
	Settlement of Concrete Structures		Μ	There are areas of tilting, sliding, or settlement (either active or inactive) that need to be repaired. The maximum offset, either laterally or vertically, does not exceed 2 inches unless the movement can be shown to be no longer actively occurring. The integrity of the structure is not in danger.	
			U	There are areas of tilting, sliding, or settlement (either active or inactive) that threaten the structure's integrity and performance. Any movement that has resulted in failure of the waterstop (possibly identified by daylight visible through the joint) is unacceptable. Differential movement of greater than 2 inches between any two adjacent monoliths, either laterally or vertically, is unacceptable unless it can be shown that the movement is no longer active. Also, if the floodwall is of I-wall construction, then any visible or measurable tilting of the wall toward the protected side that has created an open horizontal crack on the riverside base of a monolith is unacceptable.	
6.	Foundation of Concrete	A	А	No active erosion, scouring, or bank caving that might endanger the structure's stability.	Justification: No issues observed.
StructuresMThere are areas where the ground is eroding towards the base of the structure. Efforts need to be taken to slow and repair this erosion, but it is not judged to be close enough to the structure or to be progressing rapidly enough to affect structural stability before the next inspection. For the purposes of inspection, the erosion or scour is not closer to the riverside face of the wall than twice the floodwall's underground base width if the wall is of L-wall or T-wall construction; or if the wall is of sheetpile or I- wall construction, the erosion is not closer than twice the wall's visible height. Additionally, rate of erosion is such that the wall is expected to remain stabile until the next inspection.					
			U	Erosion or bank caving observed that is closer to the wall than the limits described above, or is outside these limits but may lead to structural instabilities before the next inspection. Additionally, if the floodwall is of I-wall or sheetpile construction, the foundation is unacceptable if any turf, soil or pavement material got washed away from the landside of the I-wall as the result of a previous overtopping event.	

Floodwalls: Griffith

For use during Initial and Continuing Eligibility Inspections of all floodwalls

	Rated Item	Rating		Rating Guidelines	Location/Remarks/Recommendations
7.	Monolith Joints	A	Α	The joint material is in good condition. The exterior joint sealant is intact and cracking/ desiccation is minimal. Joint filler material and/or waterstop is not visible at any point.	Justification: No issues observed.
			Μ	The joint material has appreciable deterioration to the point where joint filler material and/or waterstop is visible in some locations. This needs to be repaired or replaced to prevent spalling and cracking during freeze/ thaw cycles, and to ensure water tightness of the joint.	
			U	The joint material is severely deteriorated or the concrete adjacent to the monolith joints has spalled and cracked, damaging the waterstop; in either case damage has occurred to the point where it is apparent that the joint is no longer watertight and will not provide the intended level of protection during a flood.	
			N/A	There are no monolith joints in the floodwall.	
8.	Underseepage Relief Wells/ Toe Drainage Systems	NA	Α	Toe drainage systems and pressure relief wells necessary for maintaining FDR segment / system stability during high water functioned properly during the last flood event and no sediment is observed in horizontal system (if applicable). Nothing is observed which would indicate that the drainage systems won't function properly during the next flood, and maintenance records indicate regular cleaning. Wells have been pumped tested within the past 5 years and documentation is provided.	
		Μ	Toe drainage systems or pressure relief wells are damaged and may become clogged if they are not repaired. Maintenance records are incomplete or indicate irregular cleaning and pump testing.		
			U	Toe drainage systems or pressure relief wells necessary for maintaining FDR segment / system stability during flood events have fallen into disrepair or have become clogged. No maintenance records. No documentation of the required pump testing.	
			N/A	There are no relief wells/ toe drainage systems along this component of the FDR segment / system.	
9.	Seepage		Α	No evidence or history of unrepaired seepage, saturated areas, or boils.	Justification: Camera inspection submitted on 9/28/18 for the following culverts: 72-inch RCP
		Α	Μ	Evidence or history of minor unrepaired seepage or small saturated areas at or beyond the landside toe but not on the landward slope of levee. No evidence of soil transport.	by Arbogast 36-inch RCP by the RR was inspected in 2018 to slipline for the interceptor work. No issues noted. Next inspection should be performed
			U	Evidence or history of active seepage, extensive saturated areas, or boils.	in 2023 and the report submitted.

Key: A = Acceptable. M = Minimally Acceptable; Maintenance is required. U = Unacceptable. N/A = Not Applicable. FDR = Flood Damage Reduction

Controlled Unclassified Information (CUI): This document contains levee information that shall not be released in an uncontrolled manner

Rated It	tem	Rating		Rating Guidelines	Location/Remarks/Recommendations
1. Vegetation Obstruction	n and ons	Μ	A	No obstructions, vegetation, debris, or sediment accumulation noted within interior drainage channels or blocking the culverts, inlets, or discharge areas. Concrete joints and weep holes are free of grass and weeds.	2022-0001 : Tall vegetation in drainage ditch along east service road. (M) 2022-0003 : Tall vegetation growth in drainage ditch along west service road. (M)
			Μ	Obstructions, vegetation, debris, or sediment are minor and have not impaired channel flow capacity or blocked more than 10% of any culvert openings, but should be removed. A limited volume of grass and weeds may be present in concrete channel joints and weep holes.	2022-0004 : GR-2: Garbage in inlet. (M) 2022-0033 : Tall vegetation and small trees in landside ditch. (M) Recommendation: Clear vegetation from the
			U	Obstructions, vegetation, debris, or sediment have impaired the channel flow capacity or blocked more than 10% of a culvert opening. Sediment and debris removal required to reestablish flow capacity.	ditches and remove any debris.
2. Encroacht	ments	Α	A	No trash, debris, unauthorized structures, excavations, or other obstructions present within the easement area. Encroachments have been previously reviewed by the Corps, and it was determined that they do not diminish proper functioning of the interior drainage system.	Justification: No issues observed.
			Μ	Trash, debris, unauthorized structures, excavations, or other obstructions present, or inappropriate activities noted that should be corrected but will not inhibit operations and maintenance or emergency operations. Encroachments have not been reviewed by the Corps.	
			U	Unauthorized encroachments or inappropriate activities noted are likely to inhibit operations and maintenance, emergency operations, or negatively impact the integrity of this component of the interior drainage system.	
3. Ponding A	Areas	NA	Α	No trash, debris, structures, or other obstructions present within the ponding areas. Sediment deposits do not exceed 10% of capacity.	
			Μ	Trash, debris, excavations, structures, or other obstructions present, or inappropriate activities that will not inhibit operations and maintenance. Sediment deposits do not exceed 30% of capacity.	
			U	Trash, debris, excavations, structures, or other obstructions, or other encroachments or activities noted that will inhibit operations, maintenance, or emergency work. Sediment deposits exceeds 30% of capacity.	
			N/A	There are no ponding areas associated with the interior drainage system.	

	Rated Item	Rating		Rating Guidelines	Location/Remarks/Recommendations
4.	Gates A		Α	Fencing is in good condition and provides protection against falling or unauthorized access. Gates open and close freely, locks are in place, and there is little corrosion on metal parts.	Justification: No issues observed.
			Μ	Fencing or gates are damaged or corroded but appear to be maintainable. Locks may be missing or damaged.	
			U	Fencing and gates are damaged or corroded to the point that replacement is required, or potentially dangerous features are not secured.	
			N/A	There are no features noted that require safety fencing.	
5.	Concrete Surfaces (Such as	Α	A	Negligible spalling, scaling or cracking. If the concrete surface is weathered or holds moisture, it is still satisfactory but should be seal coated to prevent freeze/ thaw damage.	Justification: No issues observed.
	gatewells, outfalls, intakes, or culverts)		Μ	Spalling, scaling, and open cracking present, but the immediate integrity or performance of the structure is not threatened. Reinforcing steel may be exposed. Repairs/ sealing is necessary to prevent additional damage during periods of thawing and freezing.	
			U	Surface deterioration or deep cracks present that may result in an unreliable structure. Any surface deterioration that exposes the sheet piling or lies adjacent to monolith joints may indicate underlying reinforcement corrosion and is unacceptable.	
			N/A	There are no concrete items in the interior drainage system.	

	Rated Item	Rating		Rating Guidelines	Location/Remarks/Recommendations
6.	Tilting, Sliding or	A	Α	There are no significant areas of tilting, sliding, or settlement that would endanger the integrity of the structure.	Justification: No issues observed.
Concrete a Sheet Pile Structures (Such as g wells, outf		ncrete and eet Pile uctures uch as gate Ils, outfalls, akes, or	Μ	There are areas of tilting, sliding, or settlement (either active or inactive) that need to be repaired. The maximum offset, either laterally or vertically, does not exceed 2 inches unless the movement can be shown to be no longer actively occurring. The integrity of the structure is not in danger.	
	intakes, or		U	There are areas of tilting, sliding, or settlement (either active or inactive) that threaten the structure's integrity and performance. Any movement that has resulted in failure of the waterstop (possibly identified by daylight visible through the joint) is unacceptable. Differential movement of greater than 2 inches between any two adjacent monoliths, either laterally or vertically, is unacceptable unless it can be shown that the movement is no longer active. Also, if the floodwall is of I-wall construction, then any visible or measurable tilting of the wall toward the protected side that has created an open horizontal crack on the riverside base of a monolith is unacceptable.	
			N/A	There are no concrete items in the interior drainage system.	
7.	Foundation of Concrete	Concrete A	Α	No active erosion, scouring, or bank caving that might endanger the structure's stability.	Justification: No issues observed.
	Structures (Such as culverts, inlet and discharge structures, or gatewells.)		М	There are areas where the ground is eroding towards the base of the structure. Efforts need to be taken to slow and repair this erosion, but it is not judged to be close enough to the structure or to be progressing rapidly enough to affect structural stability before the next inspection. The rate of erosion is such that the structure is expected to remain stabile until the next inspection.	
			U	Erosion or bank caving observed that may lead to structural instabilities before the next inspection.	
			N/A	There are no concrete items in the interior drainage system.	

	Rated Item	Rating		Rating Guidelines	Location/Remarks/Recommendations
8.	Monolith Joints	А	Α	The joint material is in good condition. The exterior joint sealant is intact and cracking/ desiccation is minimal. Joint filler material and/or waterstop is not visible at any point.	Justification: No issues observed.
		Μ	The joint material has appreciable deterioration to the point where joint filler material and/or waterstop is visible in some locations. This needs to be repaired or replaced to prevent spalling and cracking during freeze/ thaw cycles, and to ensure water tightness of the joint.		
			U	The joint material is severely deteriorated or the concrete adjacent to the monolith joints has spalled and cracked, damaging the waterstop; in either case damage has occurred to the point where it is apparent that the joint is no longer watertight and will not provide the intended level of protection during a flood.	
			N/A	There are no monolith joints in the interior drainage system.	

	Rated Item	Rating	Rating Guidelines	Location/Remarks/Recommendations	
Disc	Culverts / Discharge Pipes	scharge pesAwould result in significant water leakage. The pipe shape is st essentially circular. All joints appear to be closed and the soil Corrugated metal pipes, if present, are in good condition with the original coating still in place (either asphalt or galvanizin, been relined with appropriate material, which is still in good Condition of pipes has been verified using television camera 	Α	would result in significant water leakage. The pipe shape is still essentially circular. All joints appear to be closed and the soil tight. Corrugated metal pipes, if present, are in good condition with 100% of the original coating still in place (either asphalt or galvanizing) or have been relined with appropriate material, which is still in good condition. Condition of pipes has been verified using television camera video taping or visual inspection methods within the past five years, and the report for	Justification: Camera inspection submitted on 9/28/18 for the following culverts: 72-inch RCP by Arbogast 36-inch RCP by the RR was inspected in 2018 to slip line for the interceptor work. No issues noted. Next inspection should be performed in 2023.
				water and need to be repaired, but the entire length of pipe is still structurally sound and is not in danger of collapsing. Pipe shape may be ovalized in some locations but does not appear to be approaching a curvature reversal. A limited number of joints may have opened and soil loss may be beginning. Any open joints should be repaired prior to the next inspection. Corrugated metal pipes, if present, may be showing corrosion and pinholes but there are no areas with total section loss. Condition of pipes has been verified using television camera video taping or visual inspection methods within the past five years, and the report for	
			U Culvert has deterioration and/or has significant leakage; it is in danger of collapsing or as already begun to collapse. Corrugated metal pipes have suffered 100% section loss in the invert. HOWEVER: Even if pipes appear to be in good condition, as judged by an external visual inspection, an Unacceptable Rating will be assigned if the condition of pipes has not been verified using television camera video taping or visual inspection methods within the past five years, and reports for all pipes are not available for review by the inspector.		
			N/A There are no discharge pipes/ culverts.		

Rated Item	Rating		Rating Guidelines	Location/Remarks/Recommendations
10. Sluice / Slide Gates	Α	Α	Gates open and close freely to a tight seal or minor leakage. Gate operators are in good working condition and are properly maintained. Sill is free of sediment and other obstructions. Gates and lifters have been maintained and are free of corrosion. Documentation provided during the inspection.	2022-0006 : GR-2: Gate completely closed. (A) 2022-0008 : GR-1: Turned gate five times, Griffith did not want to close all the way. (A)
		Μ	Gates and/or operators have been damaged or have minor corrosion, and open and close with resistance or binding. Leakage quantity is controllable, but maintenance is required. Sill is free of sediment and other obstructions.	
		U	Gates do not open or close and/or operators do not function. Gate, stem, lifter and/or guides may be damaged or have major corrosion.	
		N/A	There are no sluice/ slide gates.	
11. Flap Gates/ Flap Valves/	Μ	Α	Gates/ valves open and close easily with minimal leakage, have no corrosion damage, and have been exercised and lubricated as required.	2022-0002 : GR-2: Flap gate stuck open. (M) Recommendation: Remove debris from flap gate.
Pinch Valves		Μ	Gates/ valves will not fully open or close because of obstructions that can be easily removed, or have minor corrosion damage that requires maintenance.	
		U	Gates/ valves are missing, have been damaged, or have deteriorated to the point that they need to be replaced.	
		N/A	There are no flap gates.	
12. Trash Racks		Α	Trash racks are fastened in place and properly maintained.	Justification: No issues observed.
(non- mechanical)	Α	М	Trash racks are in place but are unfastened or have bent bars that allow debris to enter into the pipe or pump station, bars are corroded to the point that up to 10% of the sectional area may be lost. Repair or replacement is required.	
		U	Trash racks are missing or damaged to the extent that they are no longer functional and must be replaced. (For example, more than 10% of the sectional area may be lost.)	
		N/A	There are no trash racks, or they are covered in the pump stations section of the report.	

Rated Item	Rating		Rating Guidelines	Location/Remarks/Recommendations
13. Other Metallic Items	Α	Α	All metal parts are protected from corrosion damage and show no rust, damage, or deterioration that would cause a safety concern.	Justification: No issues observed.
		Μ	Corrosion seen on metallic parts appears to be maintainable.	
		U	Metallic parts are severely corroded and require replacement to prevent failure, equipment damage, or safety issues.	
		N/A	There are no other significant metallic items.	
14. Riprap Revetments of Inlet/	Α	Α	No riprap displacement or stone degradation that could pose an immediate threat to the integrity of channel bank. Riprap intact with no woody vegetation present.	Justification: No issues observed.
Discharge Areas		Μ	Minor riprap displacement or stone degradation that could pose an immediate threat to the integrity of the channel bank. Unwanted vegetation must be cleared or sprayed with an appropriate herbicide.	
		U	Significant riprap displacement, exposure of bedding, or stone degradation observed. Scour activity is undercutting banks, eroding embankments, or impairing channel flows by causing turbulence or shoaling. Rock protection is hidden by dense brush, trees, or grasses.	
		N/A	There is no riprap protecting this feature of the segment / system, or riprap is discussed in another section.	
15. Revetments other than Riprap	NA	Α	No riprap displacement or stone degradation that could pose an immediate threat to the integrity of channel bank. Riprap intact with no woody vegetation present.	
		Μ	Minor riprap displacement or stone degradation that could pose an immediate threat to the integrity of the channel bank. Unwanted vegetation must be cleared or sprayed with an appropriate herbicide.	
		U	Significant riprap displacement, exposure of bedding, or stone degradation observed. Scour activity is undercutting banks, eroding embankments, or impairing channel flows by causing turbulence or shoaling. Rock protection is hidden by dense brush, trees, or grasses.	
		N/A	There are no such revetments protecting this feature of the segment / system.	

Key: A = Acceptable. M = Minimally Acceptable; Maintenance is required. U = Unacceptable. N/A = Not Applicable. FDR = Flood Damage Reduction

Controlled Unclassified Information (CUI): This document contains levee information that shall not be released in an uncontrolled manner

Flood Damage Reduction Segments / Systems Inspection Report Griffith Interior Drainage System Page 7 of 7

Inspect ID: 2022-0027 Title: 260400006_CELRC_2022_A_0027_1_20220609T140544.jpg Rated Item: 1. Unwanted Vegetation Growth Caption: Unacceptable - Large trees near riverside toe.
Inspect ID: 2022-0029 Title: 260400006_CELRC_2022_A_0029_1_20220609T140658.jpg Rated Item: 1. Unwanted Vegetation Growth Caption: Minimally Acceptable - Tall vegetation along landside.

Inspect ID: 2022-0045 Title: 260400006_CELRC_2022_A_0045_1_20220609T142802.jpg Rated Item: 1. Unwanted Vegetation Growth Caption: Unacceptable - Large trees close to the riverside toe.
Inspect ID: 2022-0047 Title: 2604000006_CELRC_2022_A_0047_1_20220609T143139.jpg Rated Item: 2. Sod Cover Caption: Acceptable - Good sod cover.

Inspect ID: 2022-0037 Title: 260400006_CELRC_2022_A_0037_1_20220609T142001.jpg Rated Item: 3. Encroachments Caption: Minimally Acceptable - Concrete blocks on the landside slope.
Inspect ID: 2022-0049 Title: 260400006_CELRC_2022_A_0049_1_20220609T143518.jpg Rated Item: 5. Slope Stability Caption: Acceptable - Uneven slope on landside.

	Inspect ID: 2022-0023 Title: 260400006_CELRC_2022_A_0023_1_20220609T140215.jpg Rated Item: 8. Depressions/ Rutting Caption: Minimally Acceptable - Rutting on the riverside slope.
1.50	Inspect ID: 2022-0025 Title:
	260400006_CELRC_2022_A_0025_1_20220609T140341.jpg Rated Item: 8. Depressions/Rutting Caption: Minimally Acceptable - Depression holding water long landside toe.

Inspect ID: 2022-0031 Title: 2604000006_CELRC_2022_A_0031_2_20220609T141140.jpg Rated Item: 8. Depressions/ Rutting Caption: Minimally Acceptable - Rutting that holds water along landside drainage ditch.
Inspect ID: 2022-0041 Title: 260400006_CELRC_2022_A_0041_1_20220609T142352.jpg Rated Item: 8. Depressions/ Rutting Caption: Minimally Acceptable - Rutting on riverside toe.

Inspect ID: 2022-0039 Title: 2604000006_CELRC_2022_A_0039_1_20220609T142233.jpg Rated Item: 9. Cracking Caption: Acceptable - Pavement cracking on the crest.
Inspect ID: 2022-0043 Title: 2604000006_CELRC_2022_A_0043_1_20220609T142703.jpg Rated Item: 9. Cracking Caption: Minimally Acceptable - Vegetation growing in cracks in the pavement cutout.

Inspect ID: 2022-0035 Title: 2604000006_CELRC_2022_A_0035_1_20220609T141622.jpg Rated Item: 10. Animal Control Caption: Acceptable - Animal trail on landside slope.
Inspect ID: 2022-0005 Title: 2604000006_CELRC_2022_A_0005_1_20220609T133524.jpg Rated Item: 1. Unwanted Vegetation Growth Caption: Minimally Acceptable - Tall vegetation along sheet pile on riverside.

Inspect ID: 2022-0009 Title: 260400006_CELRC_2022_A_0009_1_20220609T134036.jpg Rated Item: 1. Unwanted Vegetation Growth Caption: Minimally Acceptable - Tall vegetation growth along riverside of sheet pile.
Inspect ID: 2022-0011 Title: 2604000006_CELRC_2022_A_0011_1_20220609T134208.jpg Rated Item: 1. Unwanted Vegetation Growth Caption: Minimally Acceptable - Tall vegetation along landside of sheet pile.

Inspect ID: 2022-0007 Title: 260400006_CELRC_2022_A_0007_1_20220609T133916.jpg Rated Item: 2. Encroachments Caption: Minimally Acceptable - Railroad stakes on top of sheet pile.
Inspect ID: 2022-0013 Title: 260400006_CELRC_2022_A_0013_1_20220609T134904.jpg Rated Item: 2. Encroachments Caption: Minimally Acceptable - Graffiti along entire floodwall on riverside.

Inspect ID: 2022-0015 Title: 260400006_CELRC_2022_A_0015_1_20220609T135058.jpg Rated Item: 4. Concrete Surfaces Caption: Minimally Acceptable - Crack along entire height on the riverside. Some water in the crack.
Inspect ID: 2022-0017 Title: 260400006_CELRC_2022_A_0017_1_20220609T135557.jpg Rated Item: 4. Concrete Surfaces Caption: Minimally Acceptable - Crack along entire height of floodwall on riverside.

Inspect ID: 2022-0019 Title: 2604000006_CELRC_2022_A_0019_1_20220609T135732.jpg Rated Item: 4. Concrete Surfaces Caption: Minimally Acceptable - Crack on the riverside.
Inspect ID: 2022-0021 Title: 260400006_CELRC_2022_A_0021_1_20220609T135936.jpg Rated Item: 4. Concrete Surfaces Caption: Minimally Acceptable - Large piece of concrete spalling from floodwall on the landside.

Inspect ID: 2022-0001 Title: 260400006_CELRC_2022_A_0001_1_20220609T131642.jpg Rated Item: 1. Vegetation and Obstructions Caption: Minimally Acceptable - Tall vegetation in drainage ditch along east service road.
Inspect ID: 2022-0003 Title: 2604000006_CELRC_2022_A_0003_1_20220609T131851.jpg Rated Item: 1. Vegetation and Obstructions Caption: Minimally Acceptable - Tall vegetation growth in drainage ditch along west service road.

Inspect ID: 2022-0004 Title: 260400006_CELRC_2022_A_0004_1_20220609T131722.jpg Rated Item: 1. Vegetation and Obstructions Caption: Minimally Acceptable - GR-2: Garbage in inlet.
Inspect ID: 2022-0033 Title: 260400006_CELRC_2022_A_0033_1_20220609T141337.jpg Rated Item: 1. Vegetation and Obstructions Caption: Minimally Acceptable - Tall vegetation and small trees in landside ditch.

Inspect ID: 2022-0006 Title: 260400006_CELRC_2022_A_0006_1_20220609T133139.jpg Rated Item: 10. Sluice/ Slide Gates Caption: Acceptable - GR-2: Gate completely closed.
Inspect ID: 2022-0008 Title: 260400006_CELRC_2022_A_0008_1_20220609T135627.jpg Rated Item: 10. Sluice/ Slide Gates Caption: Acceptable - GR-1: Turned gate five times, Griffith did not want to close all the way.





Flood Damage Reduction System 2605000004 / Segment 2604000006 **Public Sponsor Pre-Inspection Form**

of Engineers ®

The following information is to be provided by the levee district sponsor prior to an inspection. This information will be used to help evaluate the organizational capability of the levee district to manage the levee segment / system maintenance program.

1. Levee segment / system and sponsor: (name of the segment / syste	em and levee	e sponsor)
System 2605000004 / Segment 2604000006 CELRC		
2. Reporting period: (month/day/year to month/day/year)		
06/01/2021	to	06/01/2022
3. Summary of maintenance required by last inspection report:		
Cut grass, exercise gates, monitor the levee.		
4. Summary of maintenance performed this reporting period:		
Every 6 weeks, the grass gets cut. Twice a year, all gates are exercised and lubricated. Regular monitoring of the levee.		
5. Summary of maintenance planned next reporting period:		
Continue with routine maintenance.		
6. Summary of changes to segment / system since last inspection:		
None		
7. Problems/ issues requiring the assistance of the US Army Corps of	of Engineers	
None		

General Instructions for the Inspection of Flood Damage Reduction Segments / Systems

A. **Purpose of USACE Inspections**

The primary purpose of these inspections is to prevent loss of life and catastrophic damages; preserve the value of Federal investments, and to encourage non-Federal sponsors to bear responsibility for their own protection. Inspections should assure that Flood Damage Reduction structures and facilities are continually maintained and operated as necessary to obtain the maximum benefits. Inspections are also conducted to determine eligibility for Rehabilitation Assistance under authority of PL 84-99 for Federal and non-Federal systems. (ER 1130-2-530, ER 500-1-1)

B. Types of Inspections:

The Corps conducts several types of inspections of Flood Damage Reduction systems, as outlined below:

	Continuing Eligibility Inspections	
Initial Eligibility Inspections	Routine Inspections	Periodic Inspections
IEIs are conducted to determine whether a non-Federally constructed Flood Damage Reduction system meets the minimum criteria and standards set forth by the Corps for initial inclusion into the Rehabilitation and Inspection Program.	proper maintenance, owner preparedness, and component operation.	PIs are intended to verify proper maintenance and component operation and to evaluate operational adequacy, structural stability, and safety of the system. Periodic Inspections evaluate the system's original design criteria vs. current design criteria to determine potential performance impacts, evaluate the current conditions, and compare the design loads and design analysis used against current design standards. This is to be done to identify components and features for the sponsor that need to be monitored more closely over time or corrected as needed. (Periodic Inspections are used as the basis of risk assessments.)

C. Inspection Boundaries:

Inspections should be conducted so as to rate each Flood Damage Reduction "Segment" of the system. The overall system rating will be the lowest segment rating in the system.

Project	System	Segment
A flood damage reduction project is	A flood damage reduction system is made up of one or more flood	A flood damage reduction segment is defined as a
made up of one or more flood damage	damage reduction segments which collectively provide flood	discrete portion of a flood damage reduction system
reduction systems which were under	damage reduction to a defined area. Failure of one segment within	that is operated and maintained by a single entity. A
the same authorization.	a system constitutes failure of the entire system. Failure of one	flood damage reduction segment can be made up of
	system does not affect another system.	one or more features (levee, floodwall, pump stations,
		etc).

D. Land Use Definitions:

The following three definitions are intended for use in determining minimum required inspection intervals and initial requirements for inclusion into the Rehabilitation and Inspection Program. Inspections should be considered for all systems that would result in significant environmental or economic impact upon failure regardless of specific land use.

Agricultural	Rural	Urban
Protected population in the range of zero to 5 households per square mile protected.	to 20 households per square mile	Greater than 20 households per square mile; major industrial areas with significant infrastructure investment. Some protected urban areas have no permanent population but may be industrial areas with high value infrastructure
*	*	with no overnight population.

E. Use of the Inspection Report Template:

The report template is intended for use in all Army Corps of Engineers inspections of levee and floodwall systems and flood damage reduction channels. The section of the template labeled \"Initial Eligibility" only needs to be completed during Initial Eligibility Inspections of Non-Federally constructed Flood Damage Reduction Systems. The section labeled "General Items" needs to be completed with every inspection, along with all other sections that correspond to features in the system. The section labeled "Public Sponsor Pre-Inspection Report" is intended for completion before the inspection, if possible.

E Individual Item / Component Ratings:

Assessment of individual components rated during the inspection should be based on the criteria provided in the inspection report template, though inspectors may incorporate additional items into the report based on the characteristics of the system. The assessment of individual components should be based on the following definitions.

Acceptable Item	Minimally Acceptable Item	Unacceptable Item
The inspected item is in satisfactory condition, with		The inspected item has one or more serious
no deficiencies, and will function as intended during		deficiencies that need to be corrected. The serious
		deficiency or deficiencies will seriously impair the
	the functioning of the item as intended during the	functioning of the item as intended during the next
	next flood event.	flood event.

G. Overall Segment / System Ratings:

Determination of the overall system rating is based on the definitions below. Note that an Unacceptable System Rating may be either based on an engineering determination that concluded that noted deficiencies would prevent the system from functioning as intended during the next flood event, or based on the sponsor's demonstrated lack of commitment or inability to correct serious deficiencies in a timely manner.

Acceptable System	Minimally Acceptable System	Unacceptable System
	an engineering determination concludes that the Unacceptable items would not prevent the segment / system from performing as intended during the next flood event.	One or more items are rated as Unacceptable and would prevent the segment / system from performing as intended, or a serious deficiency noted in past inspections (which had previously resulted in a minimally acceptable system rating) has not been corrected within the established timeframe, not to exceed two years.

H. Eligibility for PL84-99 Rehabilitation Assistance:

Inspected systems that are not operated and maintained by the Federal government may be Active in the Corps' Rehabilitation and Inspection Program (RIP) and eligible for rehabilitation assistance from the Corps as defined below:

If the Overall System Rating is Acceptable	If the Overall System Rating is Minimally Acceptable	If the Overall System Rating is Unacceptable
	The system is Active in the RIP during the time that it takes to make needed corrections. Active systems are eligible for rehabilitation assistance. However, if the sponsor does not present USACE with proof that serious deficiencies (which had previously resulted in a minimally acceptable system rating) were corrected within the established timeframe, then the system will become Inactive in the RIP.	The system is Inactive in the RIP, and the status will remain Inactive until the sponsor presents USACE with proof that all items rated Unacceptable have been corrected. Inactive systems are ineligible for rehabilitation assistance.

I. Reporting:

After the inspection, the Corps is responsible for assembling an inspection report (or a summary report if it was a Periodic Inspection) including the following information:

- a. All sections of the report template used during the inspection, including the cover and pre-inspection materials. (Supplemental data collected, and any sections of the template that weren't used during the inspection do not need to be included with the report.)
- b. Photos of the general system condition and noted deficiencies.
- c. A plan view drawing of the system, with stationing, to reference locations of items rated less than acceptable.
- d. The relative importance of the identified maintenance issues should be specified in the transmittal letter.
- e. If the Overall System Rating is Minimally Acceptable, the report needs to establish a timeframe for correction of serious deficiencies noted (not to exceed two years) and indicate that if these items are not corrected within the required timeframe, the system will be rated as Unacceptable and made Inactive in the Rehabilitation Inspection Program.

J. Notification:

Reports are to be disseminated as follows within 30 days of the inspection date.

If the Overall System Rating is Acceptable	If the Overall System Rating is Minimally Acceptable	If the Overall System Rating is Unacceptable
	state emergency management agency, county emergency management agency, and to the FEMA region.	Reports need to be provided to the local sponsor, state emergency management agency, county emergency management agency, FEMA region, and to the Congressional delegation within 30 days of the inspection.



LEVEE INSPECTION MAPBOOK

For Official Use Only

Levee Segment Griffith

NLD Levee Segment ID 2604000006

Location Burr Street

Inspection Type Routine

Start Date 09-Jun-2022

End Date 09-Jun-2022

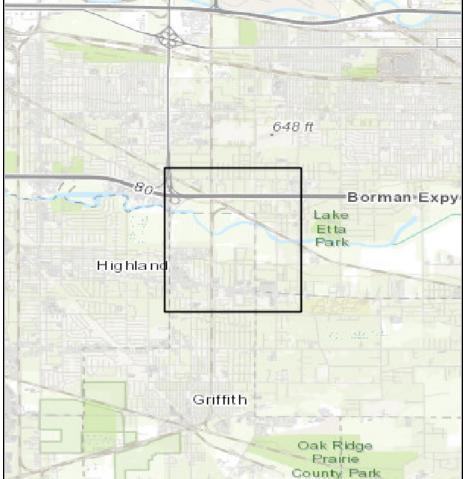
Inspected By Chris Schaal



SHEET INDEX

Levee: Griffith

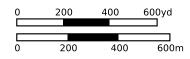
WARNING: This document is FOR OFFICIAL USE ONLY (FOUO) It contains information that may be exempt from public release under the Freedom of Information Act (5 USC 552). It is to be controlled, stored, handled, transmitted, distributed, and disposed of in accordance with USACE policy relating to FOUO information and it is not to be released to the public or other personnel who do not have a valid \"need to know\" without prior written approval of an authorized USACE official.

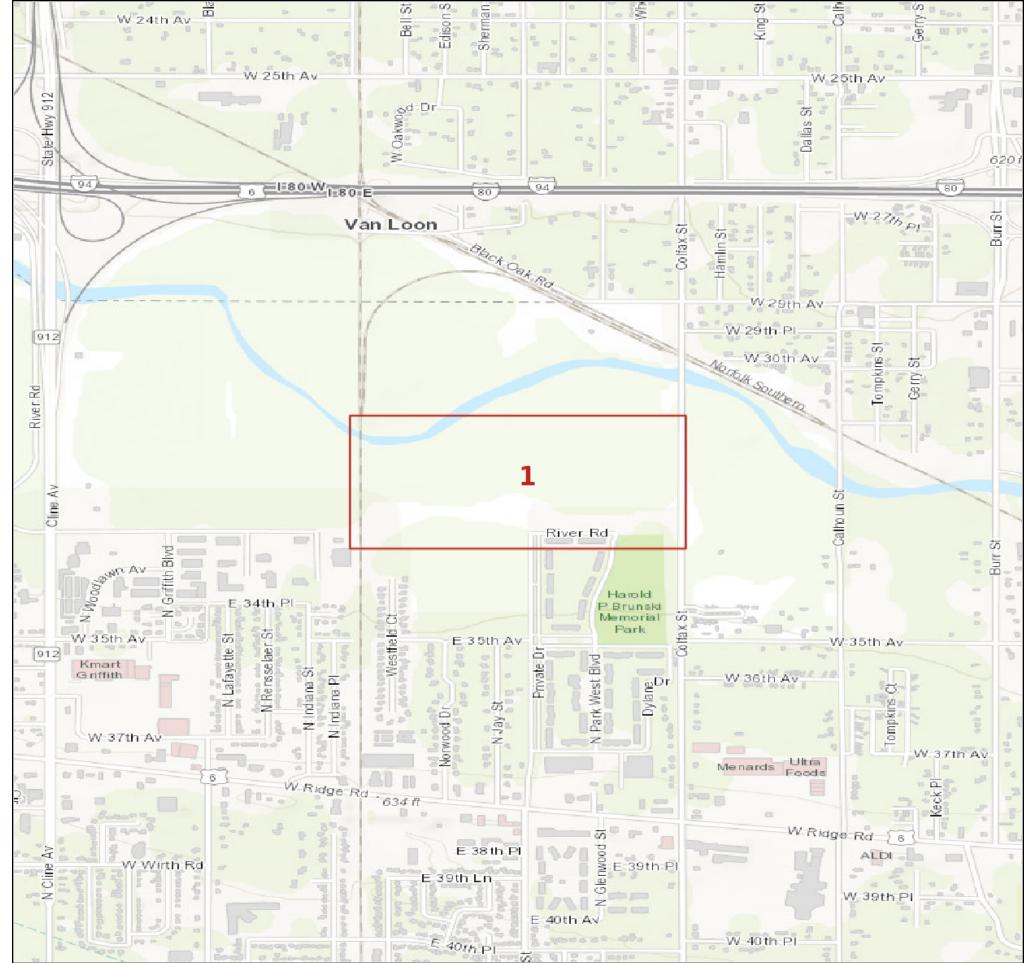


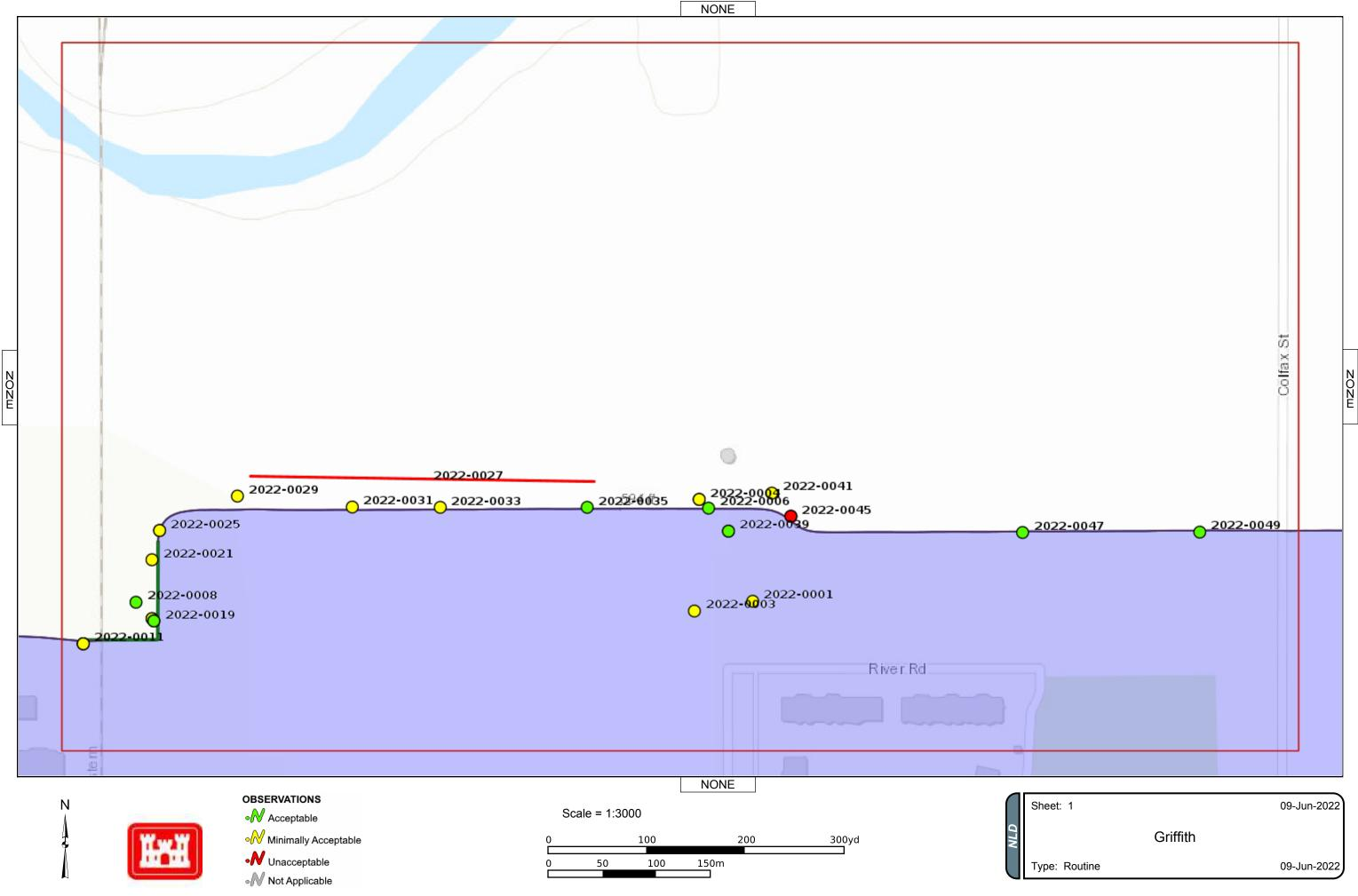
Ν

MAP ELEMENTS

1 Standard Sheets







Subset of Inspection Items for Rehabilitation Program Eligibility Determination

In order to be eligible, all of the following items must be rated A, M, N/A or Yes. Note: Item numbers listed below refer to their placement in the Inspection Checklist for the Griffith Levee.

Rehabilitation Program Eligibility Determination			
Yes	\boxtimes	Public sponsor provided maintenance information per the Public Sponsor Pre-	
No		Inspection Form.	
Yes		··· · · · · · · · · · · · · · · · · ·	
No		Non-federal levee system meets Initial Eligibility criteria.	
N/A			
		he above items is marked "No" the levee system is not eligible.	
Ratin	g	Rated Item	
Leve	e Emba	ankments	
A M U		3. Encroachments	
A U N/A		4. Closure Structures (Stop Log, Earthen Closures, Gates, or Sandbag Closures)	
A M U		5. Slope Stability	
A M U		6. Erosion/ Bank Caving	
A M U		10. Animal Control	
A M U N/A		11. Culverts/Discharge Pipes (This item includes both concrete and corrugated metal pipes.)	
A M U N/A		14. Underseepage Relief Wells/Toe Drainage Systems	
Floodwalls – N/A			
A M U		2. Encroachments	
A U N/A		3. Closure Structures (Stop Log Closures and Gates)	
A M U		5. Tilting, Sliding, or Settlement of Concrete Structures	
A M U		6. Foundation of Concrete Structures	

A 🗌 M 🗍 U 🗌	8. Underseepage Relief Wells/Toe Drainage Systems	
0 ⊡ N/A ⊠		
Interior Dra	inage System	
A ⊠ M □ U □ N/A □	9. Culverts/Discharge Pipes	
A	10. Sluice/Slide Gates	
A M U N/A	11. Flap Gates/Flap Valves/Pinch Valves	
Pump Stati	ons – N/A	
A 🗌 M 🗍 U	17. Intake and Discharge Pipelines	
A M U N/A	18. Sluice/Slide Gates	
A [] M [] U [] N/A []	19. Flap Gates/Flap Valves/Pinch Valves	
Rehabilitation Program Status		
Active 🖂	System meets all interim eligibility criteria, including having received a rating of A, M, N/A or Yes for all subset items and is therefore eligible for rehabilitation assistance.	
Inactive 🗌	System does not meet interim eligibility requirements.	
Comments: No major issues.		